



Agenda Item 7 - President's report 2021 - 2022

Rudolf Staiger
FIG-President

ww 2021 – lessons learned



ww 2021

First FIG E-Working week











September 2021- Site visit in Warsaw for the Congress 3 different venues Double-Tree-Hotel (Conference Hotel) Technical University Warsaw

Intergeo 2021

I attended Intergeo

Due to COVID we did not ran a booth there!

The event (fair + Congress) was successful, but significantly smaller compared to the years before.



Ukraine

24th February: Russian military forces invaded Ukraine and

this war is still ongoing

1st March: FIG-Council published a statement disapproving this hostile act and

requesting the Russian government to stop this immediately!

However we did not expel our 5 Russian members (2 MA, 1 AF, 2 AC)

The FIG Statutes:

- 2.2 The Federation shall **abstain** from any interference in questions of a political, racial or religious nature.
- 2.3 The Federation shall **not permit** any of its activities **to be influenced** by statements or actions of a political, social or religious nature.

FIG is also member of ISC = International Science Council

Ukraine

Due to the special situation / location of the hosting country Poland FIG Council decided

- 1. FIG-Council declared that Russian delegates and participants are not welcome at the Congress 2022 in Warsaw (Poland)
- 2. We did not accept registrations from Russia
- 3. We rejected Russian abstracts for presentation (they arrived before the 24th Feb)

Ukraine

- Before the 24th of February we discussed about *COVID19* and how it will affect our Congress?

- After the 24th of February we discussed in addition ... *Ukraine*

At this point I want to say a big thank you to our local organizers from Poland ...

because there were never doubts whether to stop the whole thing or not!!

Thank you **Barbara**, **Milka**, **Krystof**, **Janusz** and all the other helpers which are not so visible for us Internationals!!

Geospatial World Forum 2022





10-12 MAY 2022 - AMSTERDAM
09 MAY 2022 - PRE-CONFERENCE

GEOGRAPHY & HUMANITY



UN-GGIM / Geospatial societies-2

2011

United Nations
Economic
and Social Council
(ECOSOC)



the United Nations Committee of Experts on Global Geospatial Information Management (UN-GGIM)

The idea behind ...

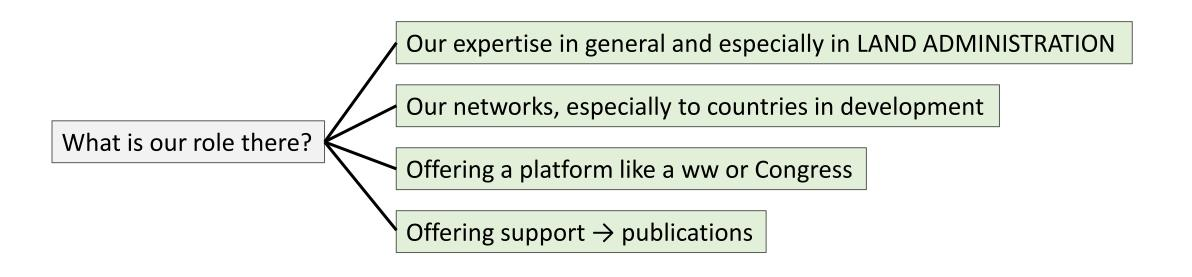
intergovernmental mechanism for making joint decisions and setting directions

the production, availability, and application of geospatial information within national, regional, and global policy frameworks

UN-GGIM / Geospatial societies-3

The stakeholders of **UN-GGIM** are the representatives of the members states

In addition, recognized NGOs like FIG are invited to participate!



UN-GGIM / Geospatial societies-4

Current activities

UN-Center of Excellence for Geodesy in Bonn (Germany)

UN-Center of Excellence for Geoinformation in Deqing (Province Zheijang, China)

IGIF = Integrated Geospatial Information Framework



implementation on country level

UN-GGIM - Geospatial Societies (UN-GGIM GS) - is one of the three networks formally recognized by the UN Committee of Experts on Global Geospatial Information Management (UN-GGIM). UN-GGIM GS is a coalition of

2020-2022 Fig is chairing the UN-GGIM - Geospatial Socities

- IEEE Geoscience and Remote Sensing Society (IEEE-GRSS)
- IAG- International Association of Geodesy
- ICA International Cartographic Association
- **FIG** International Federation of Surveyors
- IGU International Geographical Union
- IMIA International Map Industry Association
- ISDE International Society for Digital Earth (ISDE)
- ISPRS International Society of Photogrammetry and Remote Sensing

Co-operation with the United Nations and the World Bank ---- Agenda item 9

Participation to FAO and the Voluntary Guidelines VGGT in 2021 and 2022

Two joint publications were created \rightarrow FAO \rightarrow UN-ECE WPLA





A special joint FAO, FIG, UNECE/WPLA session dedicated to these publications will be held during the congress.


Support of the GLTN strategy phase 3 - Co-Lead on three activities



Special sessions on our GLTN-activities during the Congress







The History of Surveying - 7 volumes covering Three Millenniums of Measurement of Earth Jan de Graeve and Jim Smith

Summary

Together with my Council I spent a lot of time on

Crisis management and developing scenarios which is not funny at all!

However the good news is ...

Our Commissions
Networks and
Task Forces

were productive despite all the external difficulties!!

I attended and opened 5 online meetings (Commissions, YSN, ...)





This is the end of the Presidents report covering the agenda items 7, 9, 10 and 17