





### Some facts about Lantmäteriet



- National Mapping, Cadaster and Land Registration
- ☐ Top ranked in terms of public confidence (#2 in 2016)
- ☐ User financed by almost 70 %
- National coordination role in the geodata area
- Supported by a Public sector Geodata Council









The work with the new national geodata strategy was much about how to make a strategy come alive



2016-2020



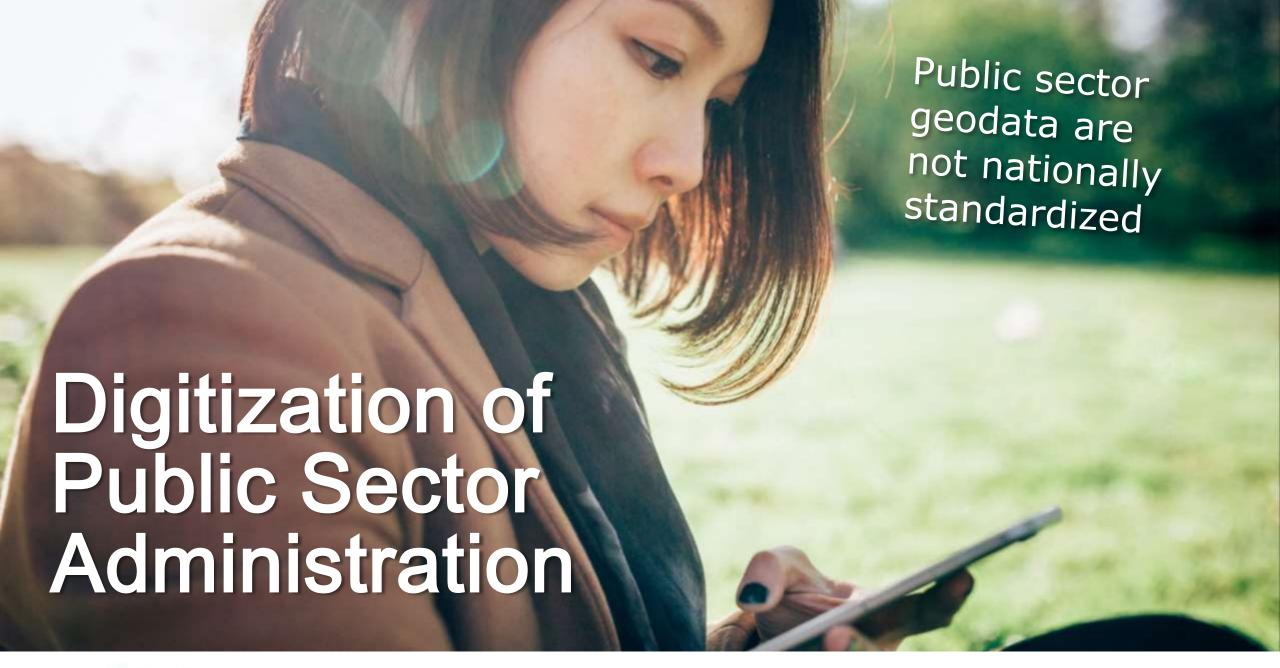




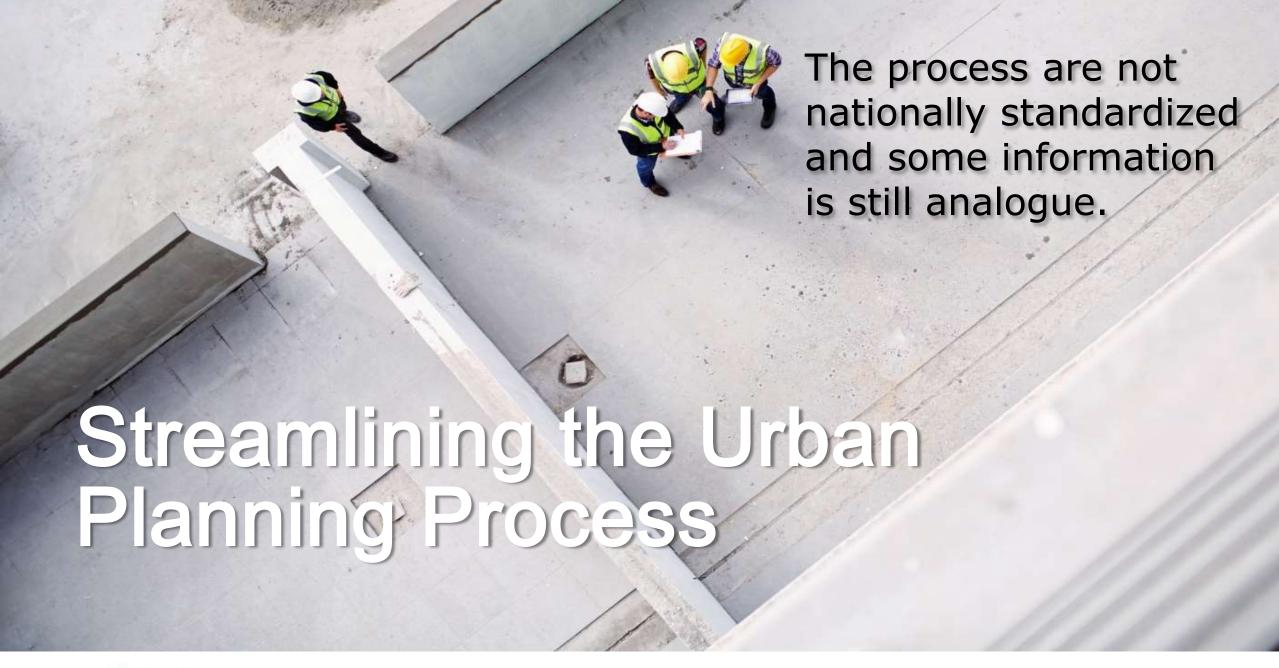




























are open

Geodata are usable



Geodata are available







Geodata are open

Geodata are usable 3

Geodata are available





Geodata are open

Geodata are usable



Geodata are available







Geodata are open

Geodata are usable

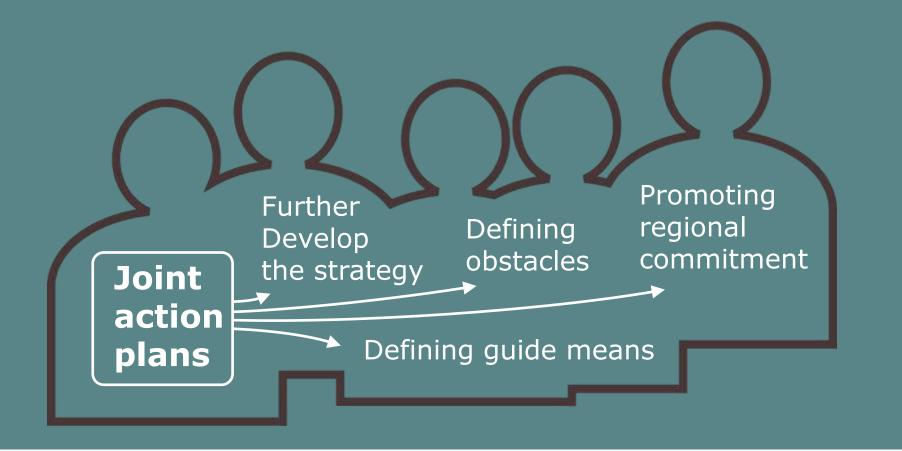
3

Geodata are available





# The strategy forms a base for an ongoing collaboration in defining the future







## Reasons for the strategy success

- ☐ An external focus on important societal challenges
- □ A National Geodata Council with committed individuals
- □ A compact and not overworked strategy
- ☐ A space and need created for continuous collaboration around the strategy handled in joint annual action plans





